Young / Sommer LLC

JEFFREY S. BAKER DAVID C. BRENNAN JOSEPH F. CASTIGLIONE JAMES A. MUSCATO II J. MICHAEL NAUGHTON ROBERT A. PANASCI ALLYSON M. PHILLIPS DEAN S. SOMMER KEVIN M. YOUNG

LAURA K. BOMYEA E. HYDE CLARKE JESSICA ANSERT KLAMI KRISTINA M. MAGNE KRISTIN LAVIOLETTE PRATT COUNSELORS AT LAW

EXECUTIVE WOODS, FIVE PALISADES DRIVE, ALBANY, NY 12205 Phone: 518-438-9907 • Fax: 518-438-9914

www.youngsommer.com

SENIOR COUNSEL MICHAEL J. MOORE KENNETH S. RITZENBERG DOUGLAS H. WARD

> OF COUNSEL SUE H.R. ADLER LAUREN L. HUNT ELIZABETH M. MORSS SCOTT P. OLSON STEPHEN C. PRUDENTE KRISTIN CARTER ROWE

> > PARALEGALS ALLYSSA T. MOODY AMY S. YOUNG

Writer's Telephone Extension: 224 dbrennan@youngsommer.com

September 19, 2017

Via Email Only

Erin Glennon, Senior Planner Planning & Development 200 Henry Johnson Blvd. First Floor, Suite #3 Albany, New York 12210

RE:

CELLCO PARTNERSHIP d/b/a Verizon Wireless Lands n/f 40 Steuben LLC 58 North Pearl Street a/k/a 40 Steuben Place City of Albany, Albany County (Section 76.34, Block 2, Lot 18)

Dear Ms. Glennon:

We represent Cellco Partnership d/b/a Verizon Wireless with respect to the above-referenced Application. We included visual simulations in our application materials that were from a prior design iteration. We are hereby supplementing our application with updated photo simulations that reflect the current, SHPO-approved proposal. I will bring copies for the Commission to the meeting.

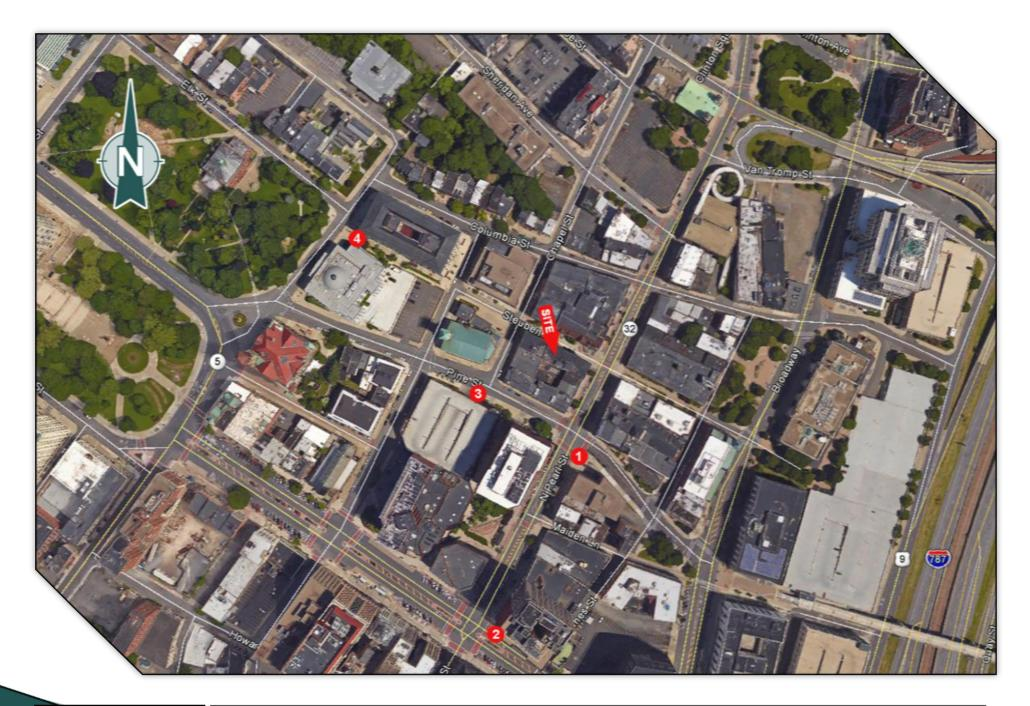
After you review this information, if you have any questions, please do not hesitate to contact me. We appreciate your consideration of this matter.

Very truly yours,

A Chenn

David C. Brennan

cc: Sara Colman (w/ encl., via e-mail only)





Albany Downtown 58 North Pearl Street Albany, New York 12207 PHOTO LOG 7072.107





Looking north from 39 North Pearl Street. Proposed installation will be visible from this location.

P-1

Distance from the photographic location to the proposed site is 250'±






Looking north from 39 North Pearl Street. Proposed installation is visible from this location.

S-1


Distance from the photographic location to the proposed site is 250'±





Looking northeast from the intersection of Pearl Street & State Street. Proposed installation will be visible from this location.

Distance from the photographic location to the proposed site is 675'±





Looking northeast from the intersection of Pearl Street & State Street. Proposed installation is visible from this location.

Distance from the photographic location to the proposed site is 675'±





Looking northeast from the intersection of Pine Street & Chapel Street. Proposed installation will be visible from this location. **P-3**

Distance from the photographic location to the proposed site is 200'±





Looking northeast from the intersection of Pine Street & Chapel Street. Proposed installation is visible from this location.

Distance from the photographic location to the proposed site is 200'±





Looking southeast from between 16 & 20 Eagle Street. Proposed installation will be visible from this location.



Distance from the photographic location to the proposed site is 500'±





Looking southeast from between 16 & 20 Eagle Street. Proposed installation is visible from this location.

S-4

Distance from the photographic location to the proposed site is 500'±